The HIP Ontology: a formal framework to support disaster risk reduction and management*

Shirly Stephen^{1,*}, Mark Schildhauer¹, Krzysztof Janowicz^{2,1}, Kitty Currier¹, Pascal Hitzler³, Cogan Shimizu⁴, Colby K. Fisher⁵ and Dean Rehberger⁶

Abstract

Open data initiatives and knowledge graphs, in synergy, have contributed to an increasing volume of disaster-related data in the Semantic Web. Synthesizing and enriching these data is critical to support all aspects of data-driven disaster risk reduction and management. A standard template that coherently defines, maps, and classifies the wide range of hazards to which communities are exposed is a key input for this task. The UNDRR-ISC Hazard Information Profiles (HIPs) provide evidence-informed standardization of hazard nomenclature and definitions and a "science-backed" classification. Unfortunately, they are not in a machine-readable format. This paper develops the HIP Ontology as its FAIR counterpart in RDF format that allows its utilization for the greater alignment and consistency of disaster data and systems within and across sectors. Moreover, since HIPs are developed through extensive and rigorous scientific consultation, the HIP Ontology will provide an important layer of data standardization, strengthening the data ecosystem for policy-making and risk management at the global, regional, and national levels. In addition, we also present the Disaster Event Ontology, which provides a schema of key concepts and relationships to link observations and spatiotemporal representations of disaster data with specific hazard types in the HIP Ontology. The two ontologies together will enhance interoperability, integration, and comprehension of disaster datasets within knowledge graphs.

Keywords

ontology, disaster management, disaster classification, hazard information profiles, knowledge graphs

1. Introduction

The integration of multi-faceted disaster-related data into knowledge graphs (KGs) is a rapidly evolving area of research and practice [1, 2] with several initiatives aimed at developing disasterdomain ontologies and vocabularies [3, 4]. Despite notable progress, challenges persist in modeling and integrating these data within an interconnected Open Knowledge Network (OKN). We draw attention to two challenges in this paper. First, lack of a reference disaster-domain ontology prevents existing disaster-related ontologies, vocabularies, data schema, and codelists from being integrated or aligned. Second, no formal and FAIR-based [3], standardized disaster

Ontology Showcase and Demonstrations Track, 9th Joint Ontology Workshops (JOWO 2024), co-located with FOIS 2024, 15-19 July, 2024, Enschede, Netherlands.

shirlystephen@ucsb.edu (S. Stephen)

¹University of California, Santa Barbara, CA, USA

²University of Vienna, Austria

³Kansas State University, KS, USA

⁴Wright State University, OH, USA

⁵Hydronos Labs, NJ, USA

⁶Michigan State University, MI, USA

^{*}This research has been supported by the National Science Foundation under Grant No. 2033521: "KnowWhereGraph: Enriching and Linking Cross-Domain Knowledge Graphs using Spatially-Explicit AI Technologies".

classification scheme exists that is suitable for linked data adoption. This paper addresses the latter challenge and proposes an ontological framework to connect this classification scheme with other disaster-themed data, enhancing their interoperability and accessibility within the Semantic Web.

Disaster data from authoritative portals like the Humanitarian Data Exchange¹, DesInventar², and EM-DAT³ are not readily semantically interoperable due to terminology discrepancies. Even linking related datasets from the same US federal agency is problematic due to ambiguity, e.g., NOAA uses the term "storm" to refer to "storm events", "storm tracks", and "storm impacts". Another example is how cyclonic phenomena are referred to by different terms across ocean basins: "hurricane" in the North Atlantic, "typhoon" in the western North Pacific, and "tropical cyclone" in the Indian Ocean and South Pacific Ocean [5]. A standardized vocabulary with mappings between synonymous hazard terms and other contextual relationships, can improve the consistency and accuracy of exchanged disaster information [6].

Before 2021, existing disaster vocabularies such as the CRED disaster classification and the IRDR Peril classification had limited scope and inconsistent naming conventions, impeding their use for harmonizing terminologically heterogeneous data. These vocabularies lacked contextual information about drivers, outcomes, and risks, restricting their utility in identifying associations within disaster data for the development of effective response and mitigation strategies. In 2021, the United Nations Office for Disaster Risk Reduction (UNDRR) and the International Science Council (ISC) launched the Hazard Information Profiles (HIPs), as a standardized hazard vocabulary to monitor and implement the Sendai Framework for Disaster Risk Reduction 2015-2030 [6]. HIPs aim to provide standardized hazard terms and definitions to inform government strategies and actions on risk reduction and operational risk management policies. They encompass detailed descriptions of over 300 hazard types, covering natural phenomena like earthquakes and hurricanes to human-induced hazards such as industrial accidents or cyber threats. Developed through a comprehensive scientific consultation, HIPs compile rich metadata for each hazard type, offering conceptual clarity, systematic classification, clear documentation, and supporting materials. The framework is also regularly updated to include new disasters and revised hazard definitions based on the latest scientific evidence. Despite their authoritative nature, it is presently documented informally and lacks machinereadable formats. To maximize their utility and efficacy in disaster risk reduction, climate resilience, and the pursuit of sustainable development goals, their adaptation to linked data is imperative. This adaptation will facilitate the integration of HIPs into data integration initiatives that align with international frameworks and agreements.

This paper presents two key contributions.

1. The HIP Ontology, the formalized counterpart of HIPs⁴, represented in OWL syntax. We utilized the Scientific Taxonomy Pattern [7] and extended SKOS [8] to hierarchically organize concepts. Additionally, we developed a metadata schema to include specific semantic annotations for various details of each hazard type, facilitating their expansion into meaningful semantic relations and rules.

¹https://data.humdata.org/

²https://www.desinventar.net/

³https://www.emdat.be/

⁴Throughout the rest of the paper we will use HIPs to refer to the informal classification scheme.

2. The Disaster Event Ontology (DEO), which conceptualizes disaster-related events, related observations, spatiotemporal aspects, and causal relations. This ontology is meant to link the HIP Ontology to other disaster-themed data.

We envision the HIP Ontology as a catalyst for advancing disaster management services towards FAIR, collaborative, and unbiased Disaster Management Systems. The formal framework will bolster the long-term development and sustainability of the HIPs classification by establishing a structured workflow for revisions. The HIP Ontology will extend its value beyond disaster management, for instance, in healthcare, as already explored in [9] to study the effects of climate change on populations, clinicians, and healthcare systems.

The remainder of this paper is organized as follows. In Sec. 2, we introduce HIPs, followed by a background on hazard events and their context in Sec. 3. In Sec. 5, we briefly overview state-of-art and limitations. We present a use case demonstrating the motivation for developing the HIP Ontology in Sec. 4. Sec. 6 describes the HIP Ontology and DEO, followed by a demonstration of their implementation in the KnowWhereGraph [1] in Sec. 7. Finally, Sec. 8 concludes the paper and outlines future work.

2. The Hazard Information Profiles for Hazard Types

The HIPs [6] provide a standardized classification of hazard types, curated through rigorous scientific consultation and peer review by experts. Designed to inform policy-making, practice, and reporting in disaster risk reduction and management, this authoritative resource includes hazard types that meet specific criteria: have the potential to impact communities, have measurable spatial and temporal components, and are associated with proactive operational measures.

The HIPs categorize hazards into eight main types, each further subdivided by cluster type, encompassing a range of specific hazards:

- Meteorological and Hydrological hazards: 9 hazard clusters and 60 specific hazards
- Extraterrestrial hazards: 1 hazard cluster and 9 specific hazards
- Geo-hazards: 3 hazard clusters and 35 specific hazards
- Environmental hazards: 2 hazard clusters and 24 specific hazards
- Chemical hazards: 9 hazard clusters and 25 specific hazards
- Biological hazards: 10 hazard clusters and 88 specific hazards
- Technological hazards: 9 hazard clusters and 53 specific hazards
- Societal hazards: 4 hazard clusters and 8 specific hazards

The structural organization of HIPs, accompanied by examples, will be discussed further in Sec. 6.1.1. The HIPs technical review document [6] not only outlines this structural organization but also details comprehensive metadata to enhance definition clarity, precision, coverage, and consensus. Each HIP is annotated with specific details including the hazard type name, reference number, authoritative definitions, the UN organization providing guidance relating to the hazard type, and supplementary annotations such as synonyms, scientific descriptions, metrics, and numerical limits. Contextual metadata such as links between hazards, risks, and impacts are also included to facilitate stakeholder engagement in loss and damage accounting, and multi-hazard analysis. It is important to note that the hazard type list compiled in HIPs remains open-ended and subject to periodic review and updates through international consensus, ensuring its ongoing relevance and accuracy.

3. Hazards, Disasters, and Impacts

Conceptually, a hazard event and its type (i.e., which is what HIPs references), are distinct yet semantically interconnected entities. The context of hazards as events is crucial for accurately interpreting and utilizing HIPs.

This section offers a high-level overview of hazards, disasters, and impacts as spatiotemporal, measurable events. Hazards are distinct from disasters, where disasters occur when hazards adversely affect the human population. UNDRR defines⁵ a disaster as a hazardous event interacting with conditions of exposure, vulnerability, and capacity, ultimately resulting in impact. Disasters can also be perceived as future risks determined probabilistically based on hazard, exposure, vulnerability, and capacity. Therefore, understanding, studying, quantifying, and reducing risk is essential for disaster prevention. Conceptually, they are distinct: disasters as events versus disasters as a risk. Nevertheless, a robust framework of hazard types and definitions that HIPs provides serves as a critical tool to manage events, investigate risks, and implement mitigation strategies.

Hazards are spatiotemporal and meteorological events that often trigger cascading effects, where one event can lead to additional events that may coincide, be connected, or disperse spatiotemporally [10]. Each event episode within a disaster cascade can vary in nature, frequency, duration, intensity, and other hazard property measurements, making it challenging to compare spatial and temporal scales of the resulting impacts. Many datasets intertwine impacts with larger disaster events, treating disaster and impact as identical phenomena. Moreover, datasets such as NOAA's Storm Events Database⁶ attribute deaths and damages to entire disaster events like Category 5 hurricanes rather than distinct storm-related episodes (e.g., strong wind, coastal flood, debris flow, lightning). Such modeling makes it difficult to estimate the hazard potential or risk from any one particular physical phenomenon (e.g., damage from a lightning strike vs. a coastal flood), or even delineate the full impact area of one particular historical event (e.g., the epicenter of an earthquake vs. the vast expanse of resulting infrastructure damage). Despite these challenges, hazards and disasters are interconnected with their impacts, yet existing ontologies poorly model these connections. A comprehensive examination of interactions between hazard categories and impact types is essential for accurate risk estimation, mitigation, and recovery efforts based on empirical evidence and predictive models. Such analyses benefit greatly from standardized and harmonized hazard types and definitions.

4. The KnowWhereGraph Use Case

The HIP and DEO ontologies are developed and evaluated within the framework of the KnowWhereGraph (KWG) [1], a densely linked geospatial knowledge graph. KWG integrates over 35 datasets from the environmental, social, and public health domains, with the aim of facilitating humanitarian relief efforts by providing up-to-date disaster situation-aware data [11]. Drawing from diverse hazard- and disaster-related sources, including federal agencies like NOAA and FEMA, KWG encompasses a wide array of disaster themes. These encompass hurricane trajectories, storm impacts, disaster declarations, as well as fire-related phenomena such as burn scars, smoke plumes, and fire forecasts.

⁵https://www.undrr.org/terminology/disaster

⁶https://www.ncdc.noaa.gov/stormevents/

From a data integration and querying standpoint within KWG, the imperative was to establish connections across diverse datasets covering various facets such as hazard occurrences, resultant impacts, affected regions, and demographic information. For instance, modeling linkages between wildfire incidents, resultant smoke plumes, and populations with underlying health conditions facilitated the identification of areas necessitating N95 mask distribution to mitigate smoke-related health risks. From the perspective of applications that interfaces KWG, the need was to resolve disparate datasets referring to identical hazard types (e.g., wildfires sourced from MTBS and NIFC agencies [12]) and summarize attributes pertaining to the same hazard event recorded across multiple data repositories.

In developing the KWG Ontology [12], which extends the HIP and DEO ontologies, our objectives were to: 1) incorporate a consistent ontology pattern for uniform querying across all hazard observational data (e.g., droughts, hurricanes, wildfires); 2) align named events (e.g., Hurricane Katrina) across disparate datasets (e.g., NOAA Storm Events, FEMA Disaster Declarations Summaries, NOAA Historical Hurricane Tracks); 3) employ methods to integrate data with authoritative classification schemes and vocabularies.

Below are examples of informal competency questions that were used to set basic requirements for designing the HIP Ontology and DEO:

- (CQ1) List all the fires that impacted Santa Barbara between 2005 and 2010.
- (CQ2) What were the human mortality impacts caused by hurricanes in the U.S. in 2005?
- (CQ3) What was the total dollar damage in California from floods that happened in 2021?
- (CQ4) List all Category 5 hurricanes that have impacted the U.S. since 2010.

The observational, spatial, and temporal context of hazards and spatial concepts in KWG is modeled by reusing external standard ontologies, including SOSA/SSN [13], GeoSPARQL [14], and OWL-Time [15]. In Fig. 1, the core classes from KWG are denoted using orange boxes, illustrating how these classes extend the standard ontologies to integrate data effectively. This figure also depicts the kernel pattern used for uniform querying across hazards and places within KWG. Furthermore, this template highlights the reusability of three standard ontologies for modeling hazard, disaster, and impact events in the subsequent sections.

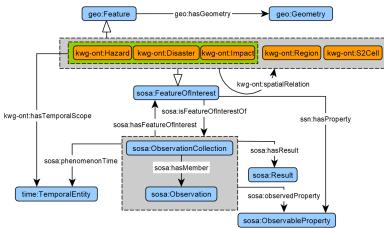


Figure 1: The five core classes of KWG (kwg-ont), in orange, extending the SOSA (sosa), SSN (ssn), GeoSPARQL (geo), and OWL-Time (time) ontologies.

5. Existing Work and Limitations

The disaster domain witnesses the ongoing development of numerous ontologies each year, primarily centered around terms related to the components of the disaster management cycle [16]. A recent comprehensive review identified 69 ontologies focusing on keywords such as Disaster, Vulnerability, Risk, Crisis, Humanitarian, Early Warning, and Emergency [3]. Notably, none of these ontologies serves as a controlled vocabulary specifically for hazards, offering standardized identifiers, representative relations, and annotated metadata for hazard types. Existing ontologies proposing disaster classification lack publicly accessible formal representations [4]. Although standardized and reference vocabularies exist for the domain, they remain informal (e.g., EM-DAT, DesInventar, IRDR Perils). In contrast, other domains, particularly biomedicine, have embraced formalized controlled vocabularies as standard practice, exemplified by renowned ontologies like the Gene Ontology and the Disease Ontology. The divide between knowledge modelers and disaster domain experts presents a significant challenge, contributing to the absence of a formalized controlled vocabulary for hazards [3]. We anticipate that the development of the HIP Ontology will bridge this gap, facilitating the refinement of HIPs and enhancing their suitability for intelligent disaster management capabilities.

6. Description of the Modeling

Scope and Overview: The HIP Ontology is developed as a part of the broader framework of the Disaster Management Domain Ontology (DMDO) [17], which is currently undergoing comprehensive development to address the broader data representation, integration, and analytic needs in the disaster domain. DMDO is intended to be a reference ontology, providing a generic but data-aware conceptualization of the disaster management life cycle [16], which distinguishes the operational phase (denoting actions un-

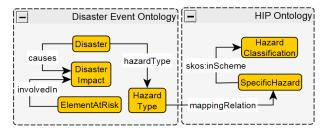


Figure 2: High-level overview of the Disaster Event Ontology (DEO) and the HIP Ontology.

dertaken to reduce the impact of the disaster), from the *phenomenon phase* (denoting the occurrence of the actual disaster and its impacts). This classification is adopted for the modularization of the DMDO ontology into two core independent but coherent ontologies: the *Disaster Event Ontology*, and the *Disaster Operational Ontology*. The Disaster Event Ontology (DEO), detailed in Sec. 6.2, conceptualizes and organizes observational data about different types of phenomena in the domain by largely reusing SOSA. Previously, in Fig. 1 we demonstrated the KWG pattern that adopts SOSA, GeoSPARQL, and OWL-Time for this specific purpose. The Disaster Operational Ontology (DOO), which is being developed as future work, is meant to model the concepts of operational effectiveness before, during, and after an emergency. Describing the DOO pattern is outside the scope of this paper. Aside from this, DMDO offers integration adaptability to include ancillary modules, such as the Disaster Properties Ontology [17] to model hazard properties.

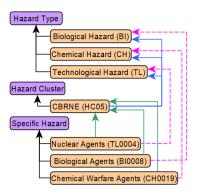


Figure 3: Poly-hierarchical classification of HIPs denoted using a subset of terms. The three top-level facets are denoted using purple boxes. Arrows denote links between terms across facets.

In the rest of this section, we describe the HIP Ontology, the DEO, and their alignment. The ontology modeling presented here was developed through an iterative and collaborative process with a team comprising of knowledge modelers from the KWG project and domain experts in the disaster relief community. The conceptualization is discussed in this paper using generic schema diagrams, and the detailed ontology and documentation are available in a public repository: https://github.com/KnowWhereGraph/dmdo/tree/main/modules/disaster-event-module.

General notation of schema diagrams: Edges with filled arrows are object properties and edges with broad heads indicate subclass relationships.

6.1. The HIP Ontology

The HIP Ontology modeling is presented in two parts. First, we introduce the conceptual model aimed at formalizing the hierarchical classification structure of HIPs. Next, we present a metadata framework meticulously designed to encapsulate the metadata extracted from their PDF technical review document [6].

6.1.1. Modeling the Classification Structure

As discussed earlier in Sec. 2, each HIP is structured into three hierarchical facets, representing distinct categories of hazard terminology: *Hazard Type*, *Hazard Cluster*, and *Specific Hazard*. Terms within each facet are interconnected with one or multiple terms in the parent facet. For example, in Fig. 3, we observe a subset of HIPs where three specific hazards (Nuclear Agents, Biological Agents, Chemical Warfare Agents) are linked to the same hazard cluster (CBRNE), which is, in turn, associated with multiple hazard types in the topmost facet. Initially, we constructed the HIP Ontology as a poly-hierarchical ontology using only subclass relations. This choice stemmed from the lack of explicit relation types such as partonomy, membership, or hypernymy defined over the links in HIPs. However, we soon recognized that this approach led to incorrect inferencing. For instance, adopting a strict class-subclass poly-hierarchical classification over the example in Fig. 3 would mean inferring any instance of Chemical Hazard (e.g., Hydrogen Cyanide) as an instance of Biological Hazard, which is undesirable. Consequently, we opted to relate facets and their instances in the HIP Ontology using other semantic relations that are not necessarily transitive, such as hypernymy and membership relations.

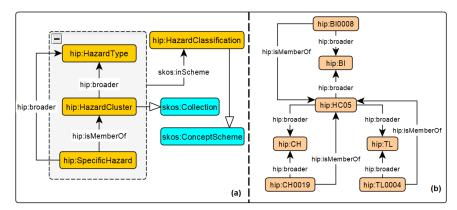


Figure 4: (a) Schema diagram denoting the structural organization of concepts in the HIP ontology. (b) Example of the HIPs classification (from Fig. 3) as modeled in the HIP Ontology.

Fig. 4 (a) illustrates the schema diagram detailing the hierarchical organization of HIP Ontology concepts. The diagram showcases the three distinct facets of HIPs, which are represented as disjoint subclasses within the hip:HazardClassification scheme. This scheme is identified as a subclass of the skos:ConceptScheme class [8]. At the lowest level of the hierarchy is the hip:SpecificHazard class, which encapsulates all named hazards. The hip:HazardType class at the top level of the hierarchy represents generic hazard types categorized by their nature of origin. Situated between these levels, the hip:HazardCluster class serves to group specific hazards based on their corresponding generic hazard types. This class is denoted as a subclass of skos:Collection, as it specifically intends to group related hazards into clusters. Concepts within each facet are designated as subclasses of the respective facet type. Cross-facet relations among concepts are established through two taxonomic relations: hypernym-hyponym and membership, facilitating a comprehensive hierarchical structure within the HIP Ontology.

The non-transitive relation hip:broader, denoted as a sub-property of skos:broader, signifies that a specific hazard or hazard cluster concept has a narrower scope than a hazard type concept. Similarly, the hip:isMemberOf relation, a sub-property of skos:isMemberOf, denotes the membership of a specific hazard within a hazard cluster. Extending SKOS relations within the HIP namespace is specifically done to axiomatically constrain their domain and range. Fig. 3 (b) illustrates the subset of HIPs from Fig. 3 structurally formalized in the HIP Ontology.

6.1.2. Modeling the Metadata Framework

In addition to structural information, each HIP includes a comprehensive set of metadata detailed in columns 1 and 2 of Tab. 1. Column 3 of the table specifies the properties utilized to model each metadata item. This metadata framework is designed to capture temporal trends within the taxonomy and enhance the functionality of HIPs as reference specifications by attributing provenance to concept names, definitions, and descriptions.

6.2. The Disaster Event Ontology

The conceptual scope of DEO encompasses aspects related to disaster events and their impacts, connections to their classification schemes, associated properties of interest, risk elements,

HIP annotation details extracted from the natural-language documentation		HIP Ontology
Element	Description	mapping/metadata term
Name and Reference	Name of the specific hazard.	rdfs:label, hip:vernacularName
	Reference number.	hip:identifier
	Hazard type, and cluster type.	hip:broader, hip:narrower, hip:hasMember
Definition	A hazard definition, sourced from an authoritative source (such as a UN agency)	hip:definedAs o hip:Definition
	or up-to-date academic and scientific sources, that reflect scientific consensus,	(hip:Definition is an
	and are of broad international relevance. Reference(s) for the definition is cited.	entity with provenance)
Annotations	Possible synonyms, equivalents in non-English languages	hip:synonym
	Additional description elements that expand on the primary definition.	hip:describedAs o hip:Description
	Relevant and available, globally used metrics and numeric limits.	hip:measurementUnit o qudt:Unit
	References to key relevant UN conventions or multilateral treaties.	hip:relatedInstrument o hip:Instrument
	Examples of drivers, outcomes, and risk management practices or processes	hip:hasDriver o hip:Driver,
	providing concrete information on the contexts and possible impacts of hazard.	hip:hasOutcome o hip:Outcome
	Key references from publicly available scientific and institutional sources to	hip:definitionSource o prov:Entity
	support facts and statements made in the HIPs.	hip:descriptionSource o prov:Entity
Coordinating	The UN or international organizations that provide technical guidance on	hip:coordinatingEntity o prov:Agent
Organization	the hazard.	nip.coordinatingEntity o prov:Agent

 Table 1

 HIPs metadata elements and the properties used to model this information in the HIP Ontology.

and spatiotemporal characteristics. Fig. 5 and Fig. 6 illustrates the schema diagrams for DEO, demonstrating its extension of external ontologies. The three primary classes in this ontology are Event, ElementAtRisk, and PossiblyCausesRelation, which are described below.

Event: The definitions of hazard, disaster, and impact as events or phenomena vary among authoritative sources. While upper ontologies offer conceptual distinctions, our focus is on a broader definition of event ("event is anything that occurs" – cf.Wikipedia) to categorize occurrences with measurable properties as deo: Event. Both hazard and disaster occurrences have distinct attributes that characterize their intensity, magnitude, and extent. For instance, hurricanes are characterized by sustainable wind speeds, heavy precipitation, and storm surges, while

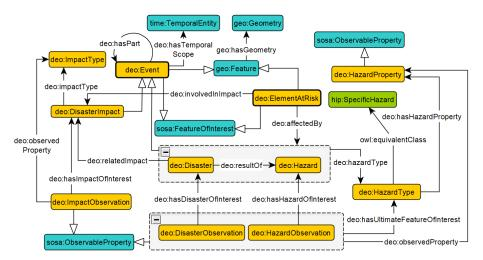


Figure 5: Schema diagram illustrating key concepts and properties in the Disaster Event Ontology. The core classes Event and ElementAtRisk are outlined in bold.

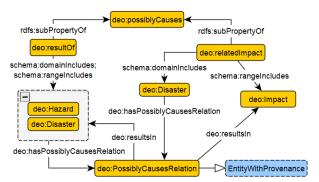


Figure 6: The schema diagram shows the general possiblyCauses relation between two events, its subproperties, and the reified PossiblyCausesRelation class.

earthquakes are typically recorded by magnitude at the epicenter. Impacts also have measurable properties such as the number of deaths, homes damaged, roads affected, and economic loss, as captured in disaster damage databases like EM-DAT and DesInventar. We model deo:Hazard, deo:Disaster, and deo:DisasterImpact as subclasses of Event, and as subclasses of the SOSA class sosa:FeatureOfInterest, which represents any entity whose property is measured during an observation. Specifying deo:Event as a subclass of geo:Feature enables standardized representation and querying of geometric attributes and spatial relationships of events with other geospatial data. The deo:hasTemporalScope property captures temporal details of when an event occurred, while deo:hasPart represents mereological relationships between event segments or episodes. This deo:hasPart relation can be specialized to denote spatiotemporal parts of events (e.g., tracks segments of a hurricane), or impact parts (e.g., impacts of individual episodes of a hurricane).

Each instance of deo:Hazard and deo:Disaster represents a specific type of hazard, identified by the deo:HazardType class and related using the deo:hazardType property. The deo:HazardType class refers to the hazard theme and is the ultimate feature of interest in SOSA terminology. It acts as the connector between the DEO and the HIP ontology. In Fig. 5, the class-equivalence mapping between the hip:SpecificHazard and deo:HazardType illustrates how observations and other hazard-themed data represented using DEO can utilize the HIP ontology for classification and enrichment. The relation between a hazard type and its specific properties (e.g., a hurricane's size, intensity, speed, and direction) is represented using the deo:hasHazardProperty relation. Similarly, the impact type of a disaster is denoted using the deo:ImpactType class and deo:impactType property.

PossiblyCausesRelation: Hazards can serve as the origins of disasters or as a series of cascading events that lead to disasters [10]. We denote the relationship between deo:Disaster and deo:Hazard using deo:resultOf. For example, in the case of Hurricane Katrina, the event remained a hazard until making landfall, after which it transformed into a disaster event causing damage, deaths, and injuries along its path. The deo:relatedImpact relation denotes the relationship between deo:Disaster and deo:Impact.

The deo:possiblyCauses relation generalizes any explicit or inferred causal or correlation relation between events, including the deo:relatedImpact and deo:resultOf relations as

shown in Fig. 6. However, causal links between hazards or disasters are often not explicit within a dataset or across different datasets integrated into KWG. Given the complex and cascading nature of disasters and their underlying risk drivers, causal relationships in disaster contexts are non-linear and cannot be simplistically captured by, or inferred into a causal predicate. To address this complexity, we adopt reification to attach provenance and additional information, such as interacting factors and conditions, quantitative models, or participatory methods used to determine causal relations. The reified class deo:PossiblyCausesRelation is employed from the causal ontology design pattern [18] to facilitate this need.

ElementAtRisk: Disasters occur when valuable assets interact with hazards. The class deo:ElementAtRisk encompasses entities of value that may be adversely affected by hazards, including living beings, buildings, facilities, economic activities, and social structures. Specific hazard properties determine the *severity* of impact on these assets, including the *exposure* of the asset to the hazard and the *intensity* of the hazard. The degree of impact is influenced by the intrinsic properties of each element-at-risk, and these are 1) the propensity of an element to suffer a loss due to a specific hazard-*vulnerability*, and 2) the capacity of an element to cope with the hazard-*resilience*). The Disaster Properties Ontology [17] elaborately models these properties within the context of DMDO.

The deo:affectedBy relation is used to denote when an element-at-risk is impacted by a hazard or disaster, while the deo:involvedInImpact relation relates the element-at-risk with the actual impact phenomenon. Assets can be affected directly by a hazard (e.g., a house is flooded; a person is injured by a landslide) or indirectly (e.g., services are interrupted, roads are blocked). The concept of *element-at-risk* can be categorized (e.g., population, buildings) and characterized (e.g., population income distribution, building age) in various ways. However, formally incorporating any specific classification scheme into DEO is outside its current scope.

7. Evaluating the HIP Ontology in KnowWhereGraph

Here, we present the adoption of the HIP ontology and DEO within KWG. Fig. 7 depicts a subset of KWG's hazard classes mapped to the HIP Ontology. The HIP Ontology now serves as the integration framework for the different hazard datasets within KWG. Purple boxes represent top-level hazard classes from each dataset, while yellow boxes indicate their subclasses. Mapping with HIP Ontology is established at both core class and subclass levels. While implementing the HIP ontology in KWG, we identified certain gaps in HIPs. For example, fire-related concepts in HIP (hip:EN0013, hip:GH0019, hip:EN0013) do not fully encapsulate specialized NIFC (National Interagency Fire Center) fire classes, leaving out categories like prescribed fire, wildland fire, and complex fire.

Upon further examination, we identified certain hazards within the *Specific Hazard* facet of HIPs that may require additional categorization. For example, tropical cyclones are categorized based on their maximum sustained winds into a tropical depression (33 knots), tropical storm (34 to 63 knots), and hurricane (64 knots) according to NOAA's National Hurricane Center. While HIPs include concepts for tropical cyclone, tropical depression, and tropical storm, the term "hurricane" is only mentioned as a synonym (included as an annotation element in the HIP ontology) for tropical cyclone. This presents a modeling challenge when working with NOAA's storm dataset, where "hurricane" represents a specific type of tropical cyclone. Therefore, as

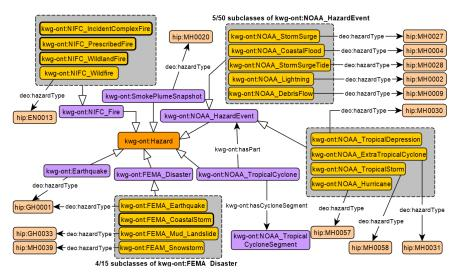


Figure 7: Illustration of the mapping between KWG (purple and yellow boxes) with concepts in the HIP Ontology (pink boxes). Concepts outlined in bold boxes do not have a corresponding mapping in HIPs.

shown in Fig. 7, we refrain from mapping the kwg-ont:NOAA_TropicalCyclone class to any HIP class to avoid inferring that every NOAA hazard event is a hurricane.

We return to the competency question CQ1 described in Sec. 4 to demonstrate querying and inferencing over the data. Fig. 8 is the SPARQL query that corresponds to CQ1. Fig. 9 demonstrates the instantiation of data within KWG using DEO and HIP. In this figure, green and purple boxes represent instances and classes, respectively, from the NOAA storm events dataset in KWG. The solid-line arrows indicate statements asserted in the graph, while the dotted-line arrows denote statements that are inferred using a reasoner for CQ1.

```
PREFIX time: <a href="http://www.w3.org/2006/time#">http://knowwheregraph/ontology/deo#">http://knowwheregraph/ontology/deo#</a>
PREFIX sosa: <a href="http://www.w3.org/ns/sosa/">http://www.w3.org/ns/sosa/</a>
PREFIX hip: <a href="https://undrr-hip.org/">https://undrr-hip.org/</a>
select ?impact where {
?impact a deo:ImpactObservation;
sosa:hasUltimateFeatureOfInterest hip:MH0058;
sosa:phenomenonTime | time:inXSDgYear "2005"^^xsd:gYear. }
```

Figure 8: SPARQL query to implement CQ1 from Sec. 4.

In addition to evaluating DEO and HIP within the KWG use-case scenario through integrating and querying data, the two ontologies were also reviewed by domain experts in humanitarian relief (specifically, experts from Direct Relief), to evaluate the ontology's coverage, structure, and overall quality. The Hermit reasoner within Protege was used to evaluate its logic-based consistency.

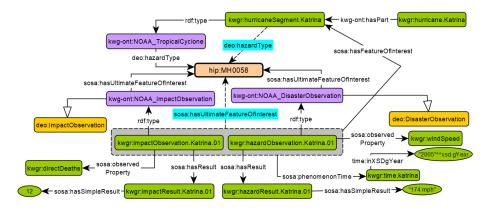


Figure 9: Example of KWG instance data that uses the HIP Ontology and populates a portion of DEO.

8. Conclusion

Integrating diverse types of hazard data in a KG enhances our understanding of hazards to build more resilient communities and reduce disaster risk. Achieving this requires a machine-readable hazard vocabulary to resolve ambiguity and create interlinked descriptions of entities that provide context to hazard data. The HIPs classification scheme offers a detailed and standardized hazard vocabulary developed through significant human effort. However, while they serve as a formal reference for disaster management practitioners, they lack formalization for implementation in information systems, particularly knowledge graphs. In this paper, we translate HIPs into a FAIR vocabulary to fulfill the data integration needs and querying capabilities within KWG. The resulting HIP Ontology hierarchically organizes terms and metadata elements from HIPs using a consistent ontology pattern. Additionally, we present the Disaster Event Ontology, which conceptualizes and organizes observational data related to different types of events in the hazard-disaster domain, largely re-using existing standardized ontologies. Together, the HIP ontology and DEO can be extended and specialized 1) for more fine-grained modeling of specific disaster needs (e.g., to model wildfire-specific disaster response actions), 2) to model specific synergies among (e.g., post-disaster and prevention actions).

Future Work: The development of the HIP Ontology has identified certain gaps in the current HIPs classification, which present opportunities for future work. As a first step, we want to engage with the developers of the HIPs to revise the schema for better alignment and consistency with data. This includes identifying and mapping identical concepts within the same facet. An example is "Tsunami" represented as four distinct specific hazards in HIPs, with distinct identifiers (MH0029, GH0006, GH0017, GH0035), based on their origin (i.e, marine, seismogenic, volcanogenic, submarine landslide trigger). Additionally, we aim to identify and address hazards that require further classification for improved representation of data.

Other aspects of future work involve applying machine learning and graph embeddings to KGs utilizing the HIP Ontology to 1) identify and model multi-hazard relationships, such as heavy rainfall resulting in a landslide or a volcanic eruption triggering a landslide; 2) annotate hazard types with the spatial regions where they are prevalent.

References

- [1] K. Janowicz, P. Hitzler, W. Li, D. Rehberger, et al., Know, know where, knowwheregraph: A densely connected, cross-domain knowledge graph and geo-enrichment service stack for applications in environmental intelligence, AI Magazine (2022).
- [2] S. Kim, Y.-W. Kwon, Construction of disaster knowledge graphs to enhance disaster resilience, in: 2022 IEEE International Conference on Big Data (Big Data), IEEE, 2022.
- [3] A. Mazimwe, I. Hammouda, A. Gidudu, Implementation of fair principles for ontologies in the disaster domain: A systematic literature review, ISPRS International Journal of Geo-Information 10 (2021) 324.
- [4] S. Liu, C. Brewster, D. Shaw, Ontologies for crisis management: A review of state of the art in ontology design and usability., ISCRAM (2013) 1–10.
- [5] NOAA, What is the difference between a hurricane and a typhoon?, https://oceanservice.n oaa.gov/facts/cyclone.html, 2024.
- [6] UNDRR, UNDRR-ISC Hazard Definition and Classification Review: Technical report (2020).
- [7] S. Stephen, C. Shimizu, M. Schildhauer, R. Zhu, K. Janowicz, P. Hitzler, A pattern for representing scientific taxonomies, Proceedings of the 13th Workshop on Ontology Design and Patterns, co-located with the 21st International Semantic Web Conference (2022).
- [8] A. Miles, J. R. Pérez-Agüera, Skos: Simple knowledge organisation for the web, Cataloging & Classification Quarterly 43 (2007) 69–83.
- [9] Z. Lokmic-Tomkins, L. J. Block, S. Davies, et al., Evaluating the representation of disaster hazards in SNOMED CT: gaps and opportunities, Journal of the American Medical Informatics Association 30 (2023) 1762–1772.
- [10] S. Mizrahi, Cascading disasters, information cascades and continuous time models of domino effects, International journal of disaster risk reduction 49 (2020) 101672.
- [11] R. Zhu, L. Cai, G. Mai, C. Shimizu, et al., Providing humanitarian relief support through knowledge graphs, in: Proceedings of the 11th on Knowledge Capture Conference, 2021.
- [12] C. Shimizu, S. Stephen, R. Zhu, K. Currier, M. Schildhauer, et al., The KnowWhereGraph Ontology: A Showcase (2023).
- [13] K. Janowicz, A. Haller, S. J. Cox, D. Le Phuoc, M. Lefrançois, SOSA: A lightweight ontology for sensors, observations, samples, and actuators, Journal of Web Semantics 56 (2019).
- [14] R. Battle, D. Kolas, GeoSPARQL: enabling a geospatial semantic web, Semantic Web Journal 3 (2011).
- [15] J. R. Hobbs, F. Pan, Time ontology in OWL, W3C working draft 27 (2006) 3–36.
- [16] L. Bosher, K. Chmutina, et al., Stop going around in circles: towards a reconceptualisation of disaster risk management phases, Disaster Prevention and Management (2021).
- [17] S. Stephen, M. Schildhauer, K. Currier, P. Hitzler, C. Shimizu, K. Janowicz, D. Rehberger, A formal framework for disaster risk properties (2023).
- [18] C. Shimizu, R. Zhu, G. Mai, M. Schildhauer, et al., A pattern for modeling causal relations between events?, in: 12th Workshop on Ontology Design and Patterns, WOP 2021, 2021.